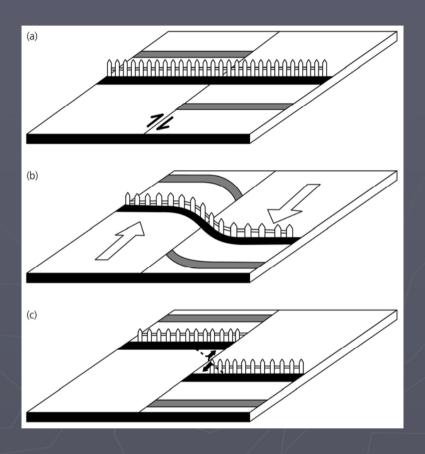
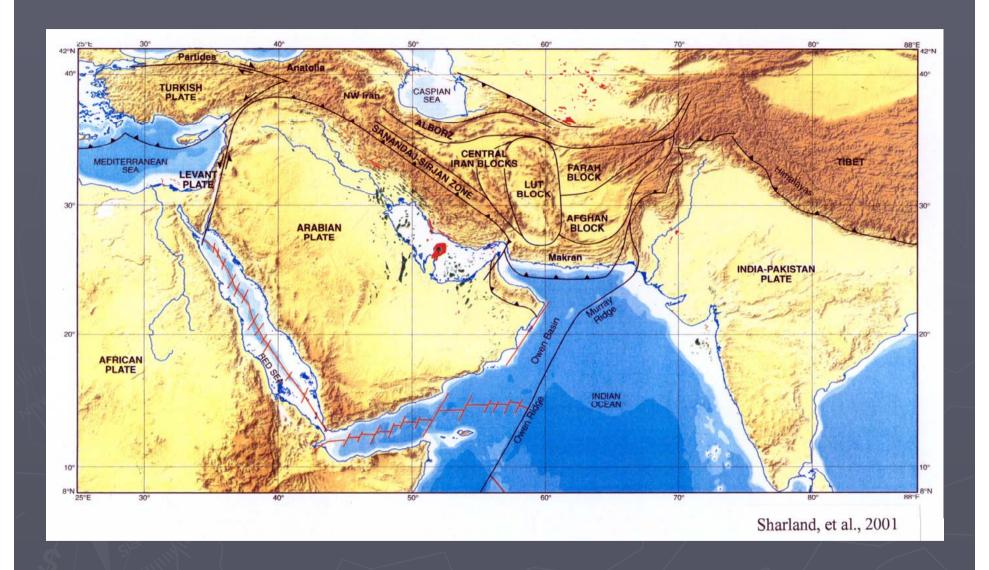
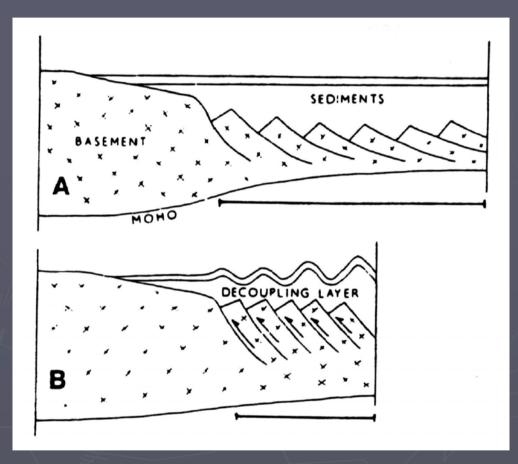
Model of the Earthquake Cycle



Interseismic

Coseismic

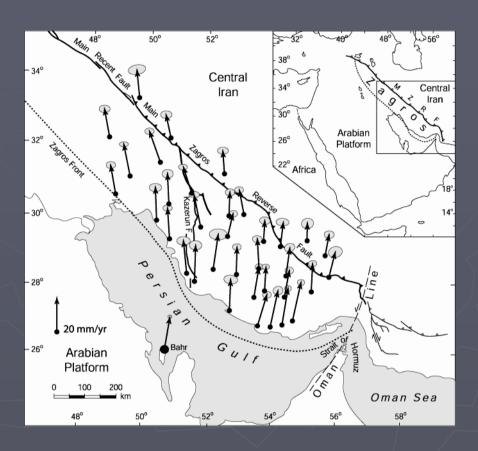




Stage 1: Extension
And sediment accumulation

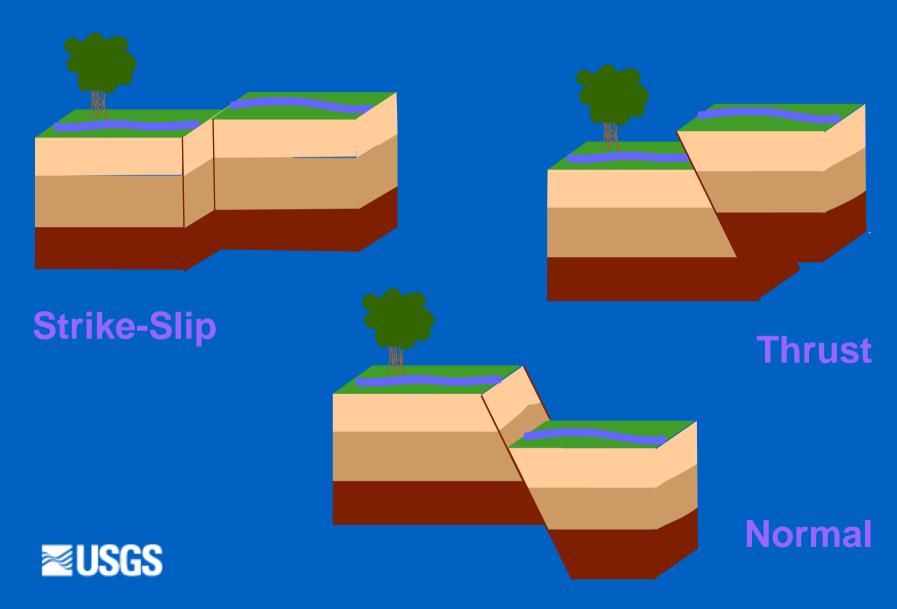
Stage 2: Contraction Folding and thrusting


GPS velocity field in an Eurasian fixed reference frame



Hessami et al. 2006

Three Types of Faults





Back tilting of bedding and ground surface resulted from normal faulting



Fault scarp

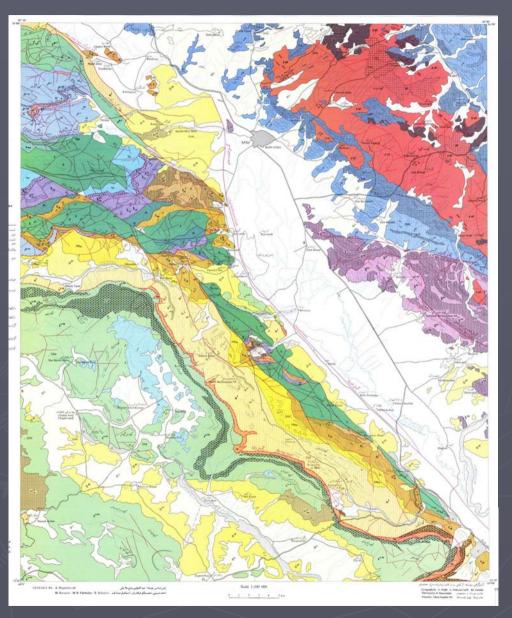


Fault scarp



Fault scarp







Geological map Scale: 1: 100,000

Geological Survey of Iran

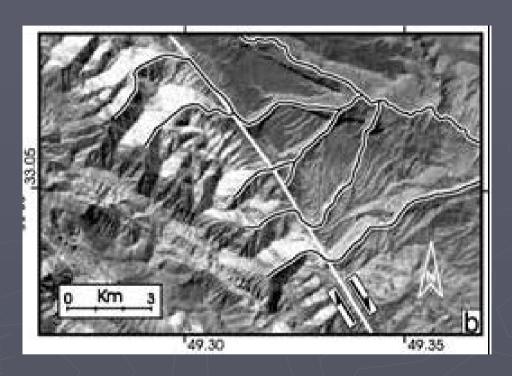
Normal Fault trace marked by Triangular facet (flatiron) NW Broujerd



Normal Fault trace marked by Triangular facet (flatiron) NW Broujerd




Right-lateral movement of streams SE Dorud



Talebian and Jackson 2002

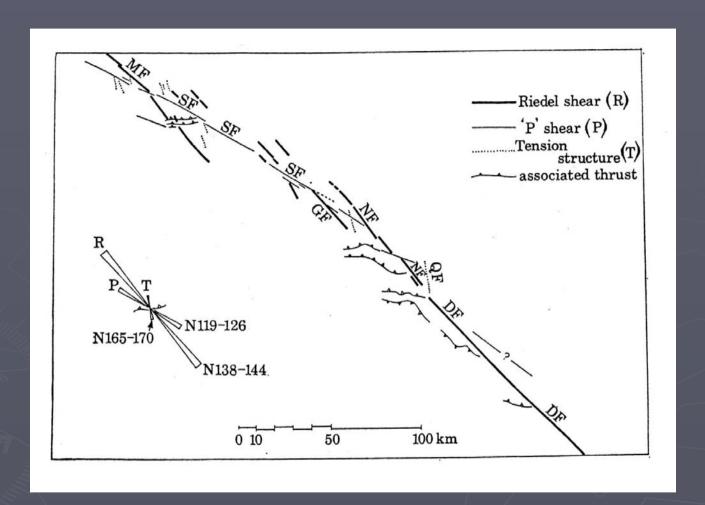
Right-lateral movement of Qanat bed Looking NE



Right-lateral movement of Qanat bed Looking SW



Different segments of the Main Recent Fault



Historical seismicity along the Main Recent Fault

